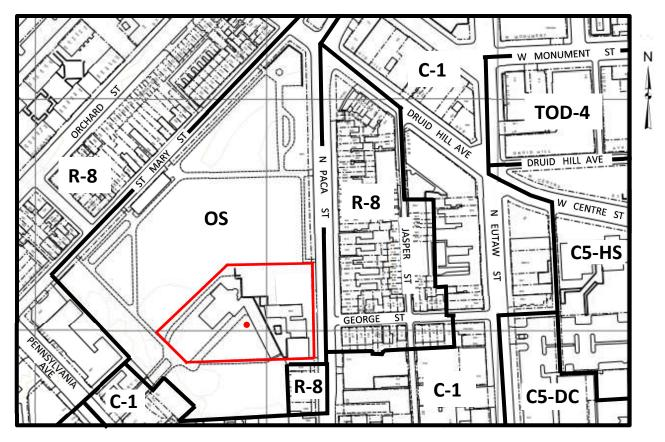
## SHEET NO. <u>55</u> OF THE ZONING MAP OF THE ZONING CODE OF BALTIMORE CITY




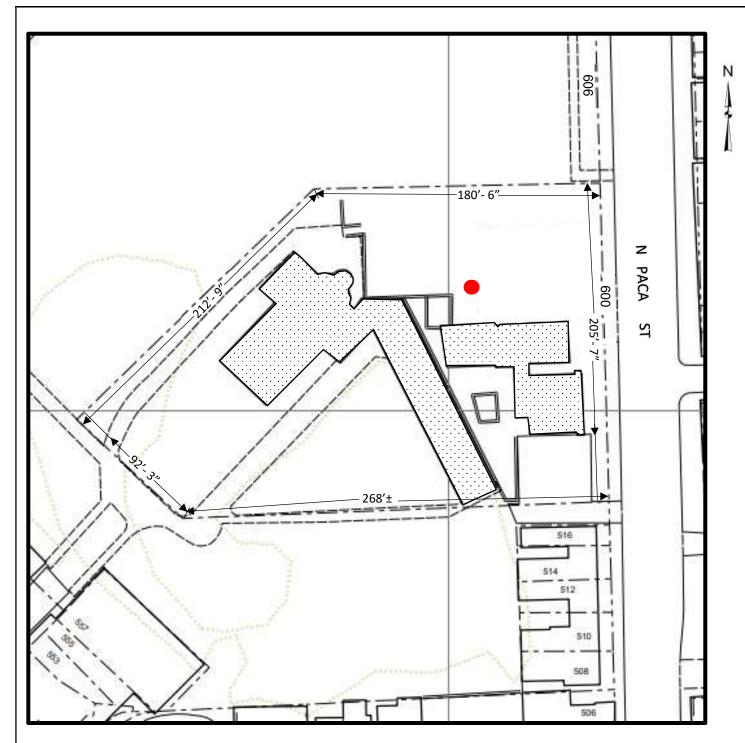
Scale: 1" = 200'

In Connection With The Property Known As No. 600 NORTH PACA STREET. The Applicant Wishes To Request The Rezoning Of The Aforementioned Property From OS Zoning District to R-8 Zoning District, As Outlined In Red Above.

WARD 17 SECTION 8

BLOCK 546 LOT 32





Scale: 1" = 60'

## 600 NORTH PACA STREET

## Sheet #2