Visualizing CPTED

Mapping 311 requests and instances of violent crime

Data mapped:

All 311 request locations (via salesforce) between 10/15/21 - 12/10/21 for:

- high grass & weeds
- traffic calming
- tree issues (inspection, down tree, fallen limb)
- rat rubout
- dirty street
- dirty alley
- housing inspection vacant residential property
- illegal dumping

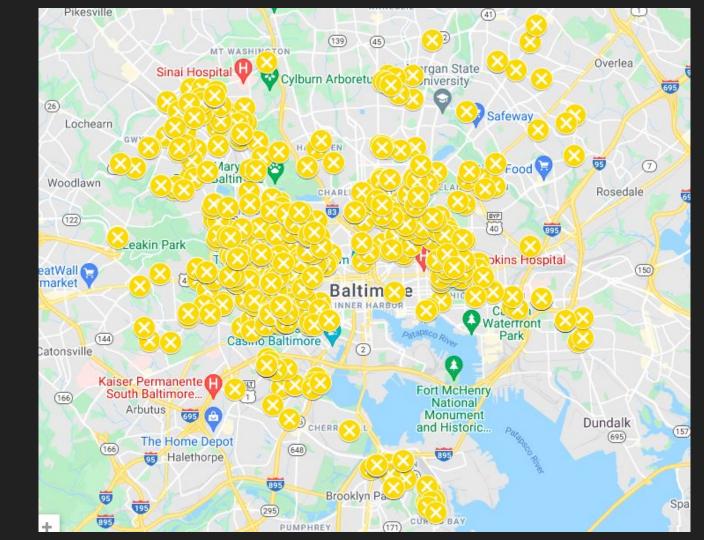
BPD's Top 10 posts

Locations of violent crimes and homicides between 1/1/21 - 12/14/21 (YTD)

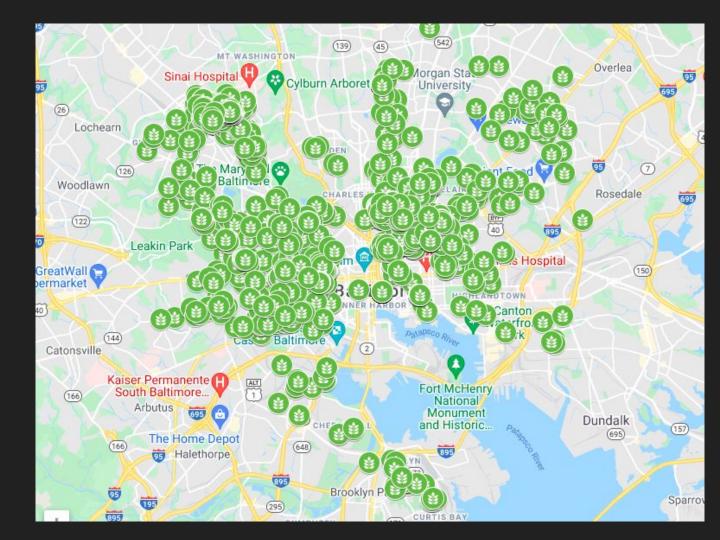
City at large

"The Black Butterfly and the White L"

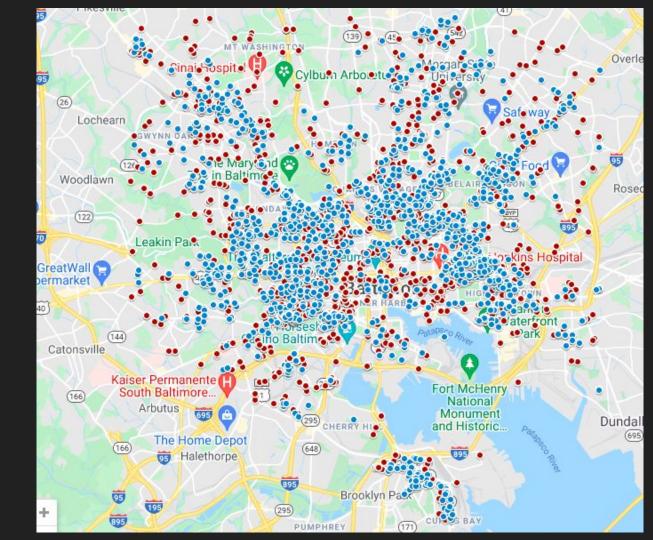
Housing inspection - Vacant residential building



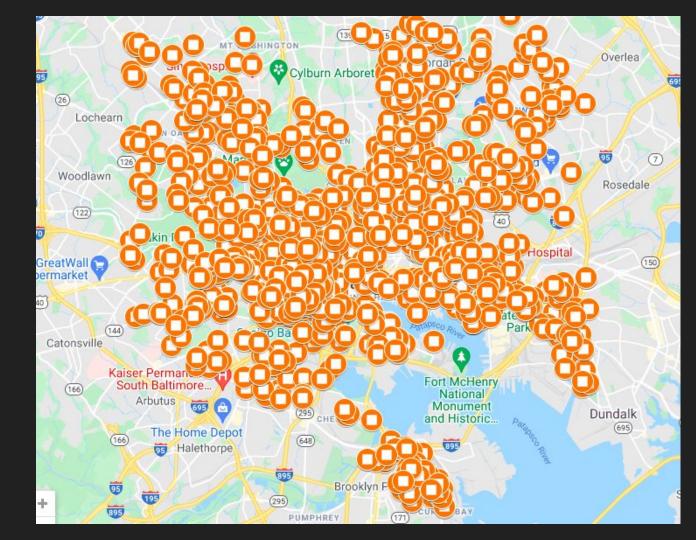
High grass and weeds (last 3 months)



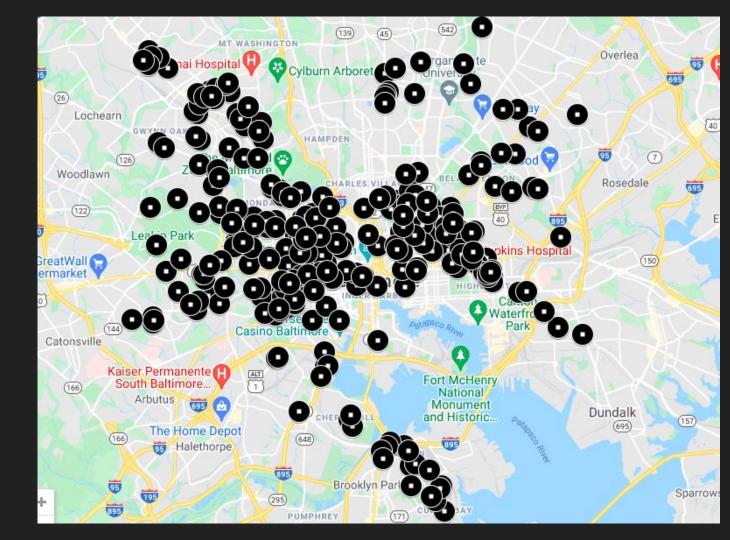
Dirty streets (blue) and dirty alleys (red)



Illegal Dumping (last 3 months)

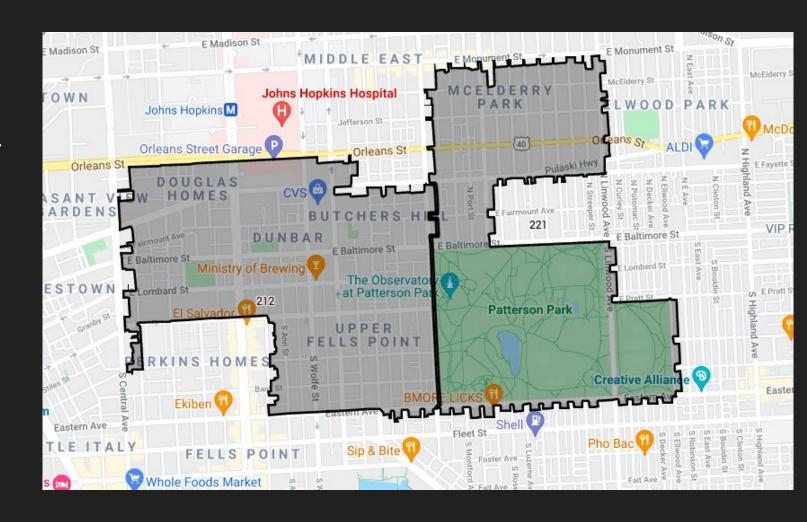


Homicides and violent crimes

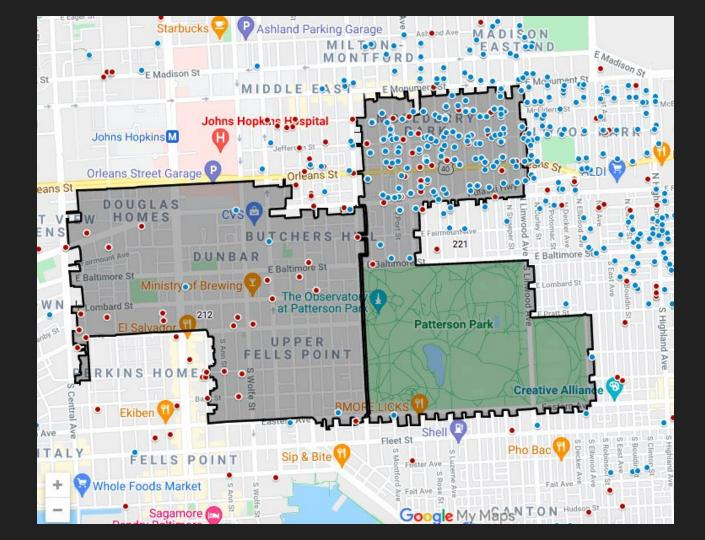


Looking closer at two top 10 posts

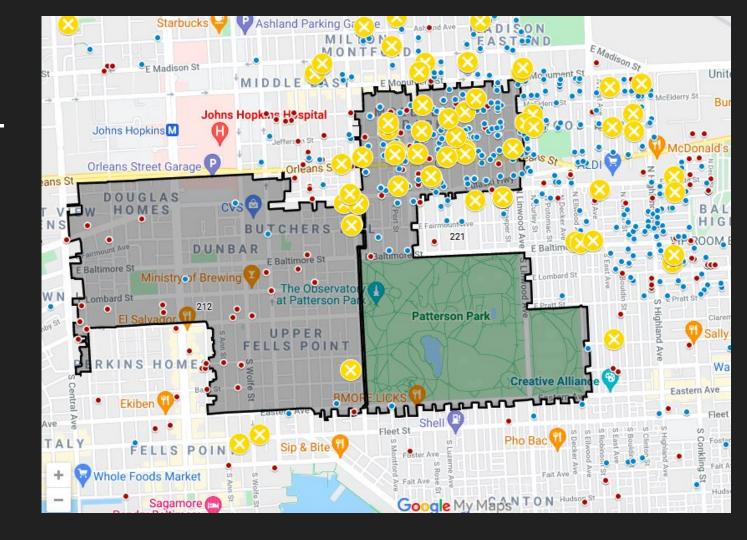
Posts 212 & 221



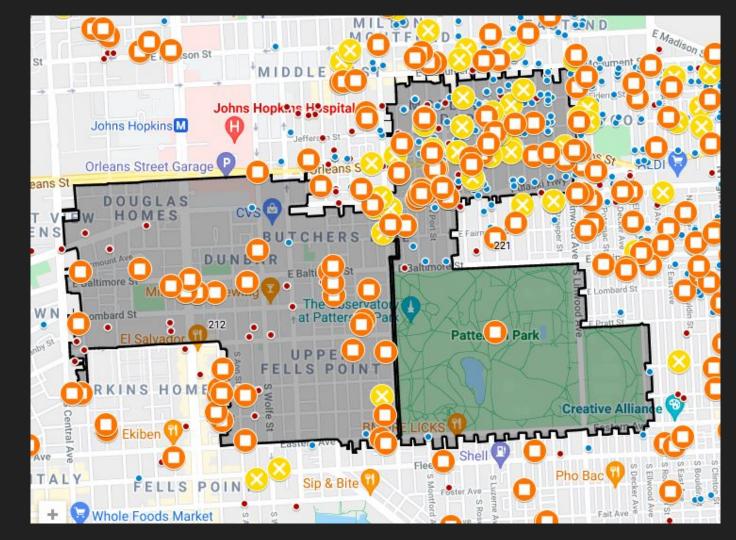
Dirty streets (blue) and dirty alleys (red)



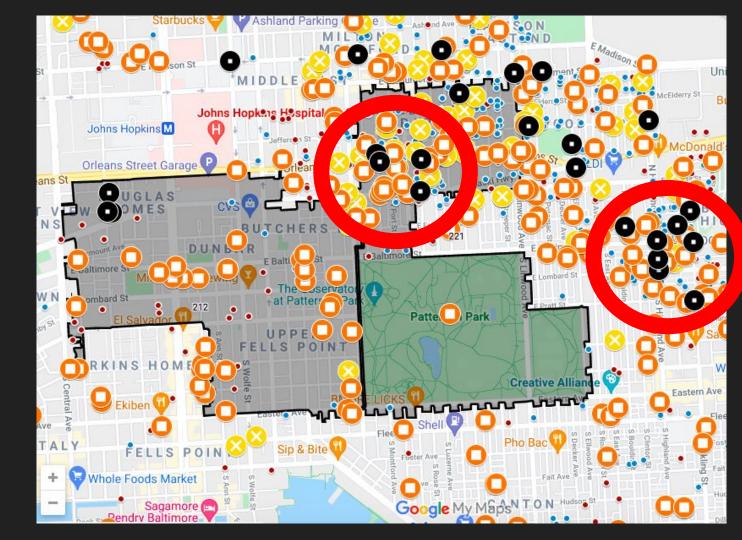
Housing inspection - Vacant residential building (last 3 months)



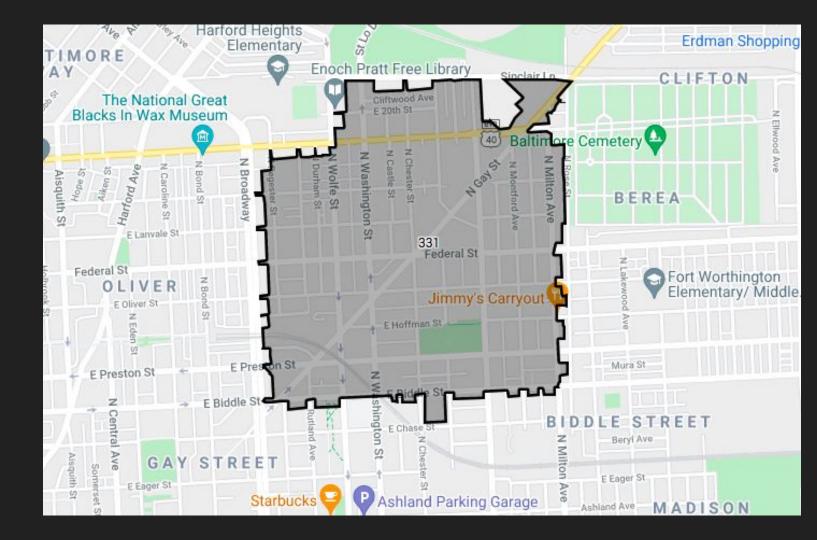
+Illegal Dumping (last 3 months)



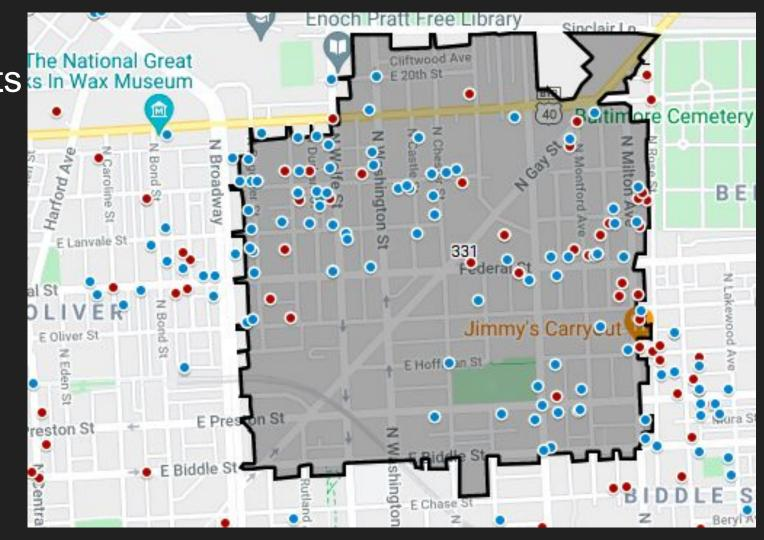
+Homicides and Violent Crimes



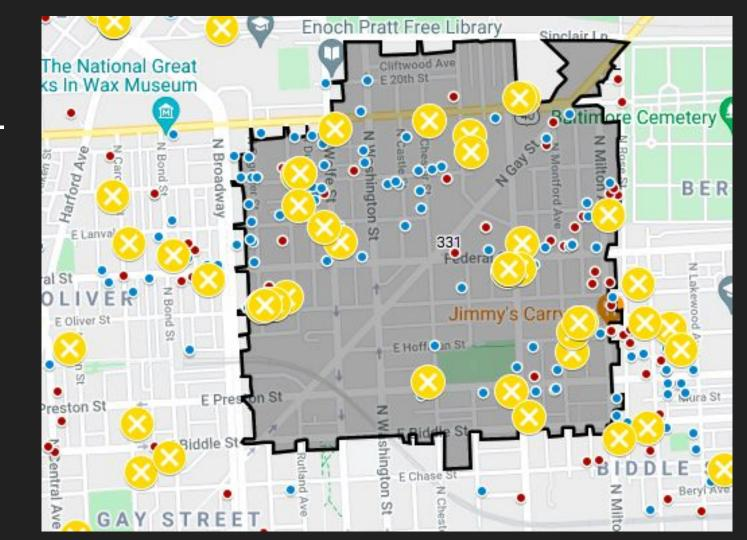
Post 331



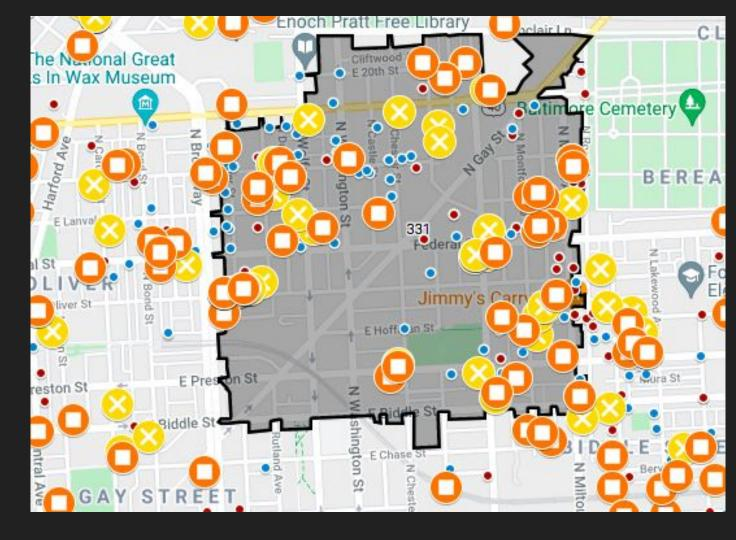
Dirty streets (blue) and dirty alleys (red)



Housing inspection - Vacant residential building (last 3 months)



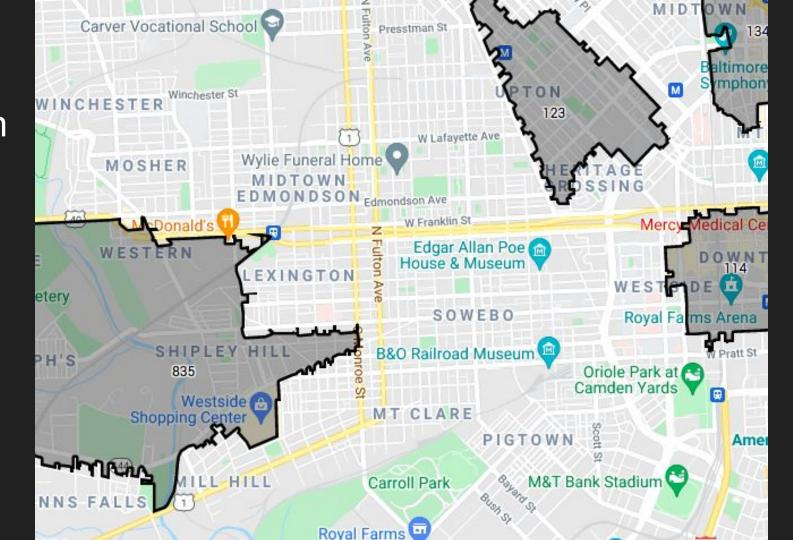
+Illegal
Dumping
(last 3 months)



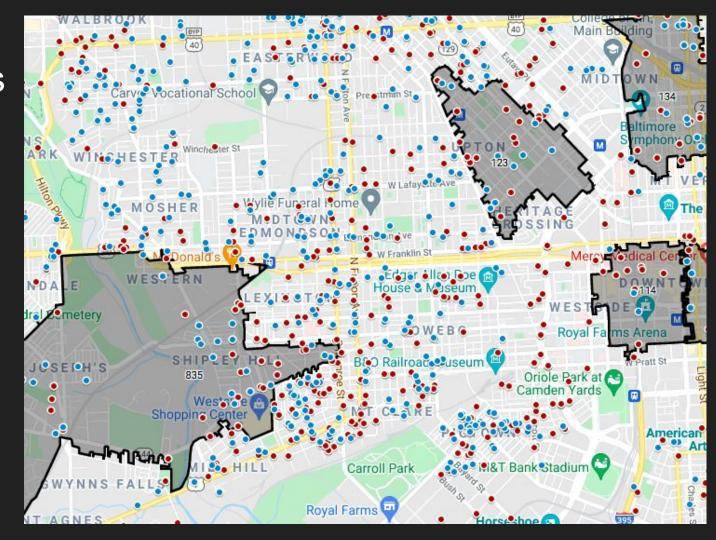
+Homicides and Violent Crimes



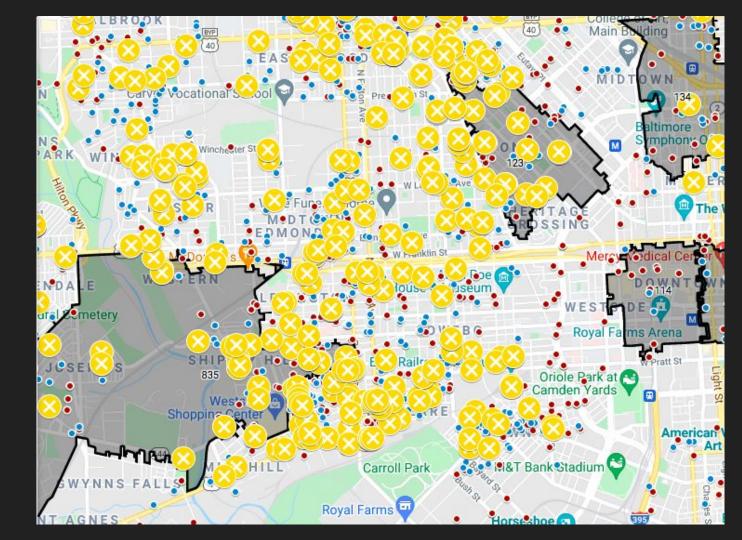
Areas between posts 123, 835, and 114



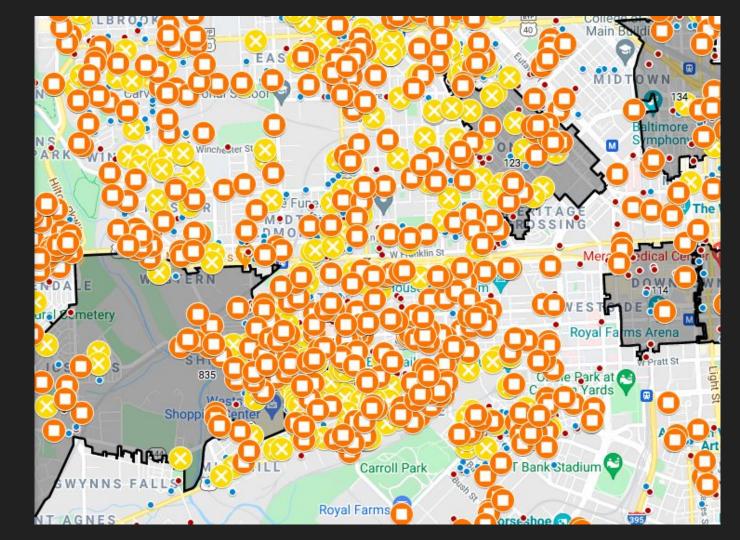
Dirty streets (blue) and dirty alleys (red)



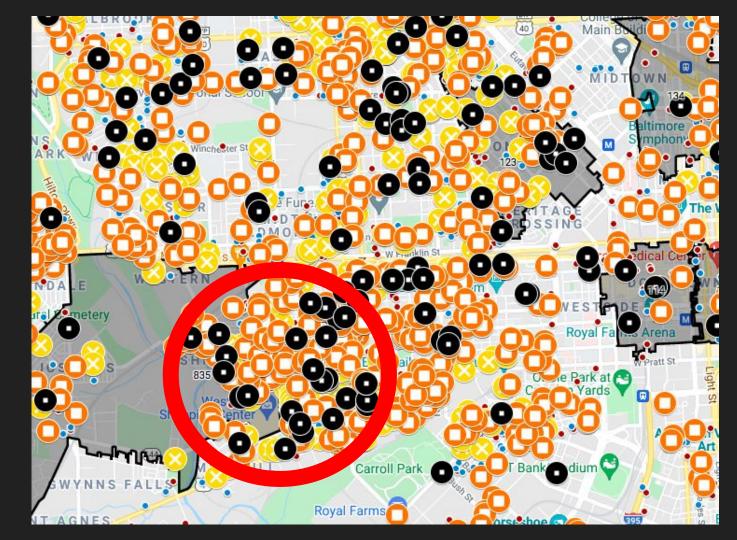
Housing inspection - Vacant residential building (last 3 months)



+Illegal
Dumping
(last 3 months)



+Homicides and Violent Crimes



Questions to consider:

- How do we strategically address these patterns in requests for city services?
- How do we strengthen neighborhoods where structural disinvestment and racism correlate with need for city services, blight, and crime?
- What is MONSE's role in being an accountability partner and helping to prioritize city services in distressed areas where we know there is a disproportionate need compared to the rest of the city?

Thank you especially to Kimberly Sauer (Councilman

Burnett's office), Rajiv Sharma (BPD), and my team

for your work and assistance.