

# 21-0081R CoDeMap & Decision Making

#### Presented by:

Alice Kennedy, Commissioner Kimberly Rubens, Chief of Policy & Research

October 11, 2022

# **AGENDA**

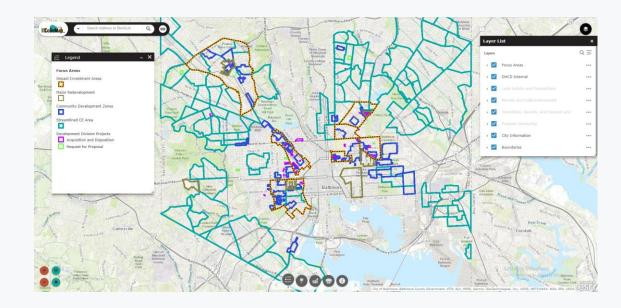
CoDeMap Overview

DHCD Data Tools

Data Driven Decision Making

### **CODEMAP OVERVIEW**

- Origins
- Data Sources
- Updating Schedule



### **CODEMAP OVERVIEW**



4 (()

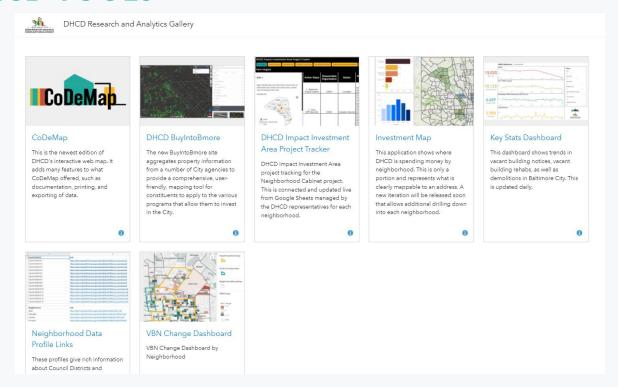
# **AGENDA**

CoDeMap Overview

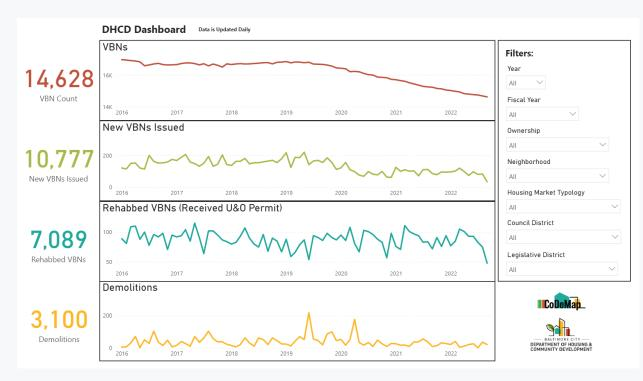
DHCD Data Tools

Data Driven Decision Making

### **KEY DHCD TOOLS**



### **DATA TOOLS - KEY STATS DASHBOARD**



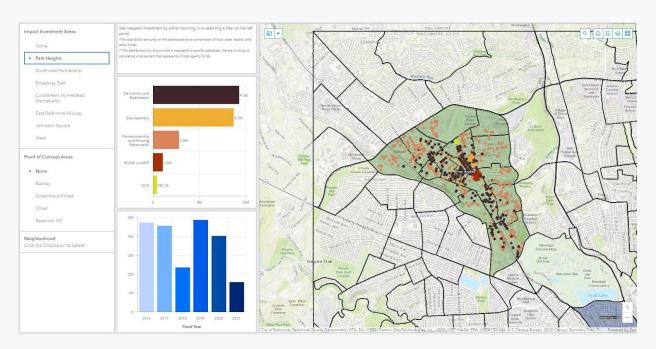
#### **About**

- •Updated 3x a day: 11:30AM, 1:30PM, and 4pm
- •Tracks key outcomes critical to Agency's Mission
- •Robust filter options to drill down into geographicspecific trends over time

#### Uses

- •Reviewed during weekly senior leadership meetings
- •Tracks outcomes of Code Enforcement and Demolition planning

### **INVESTMENT MAP**



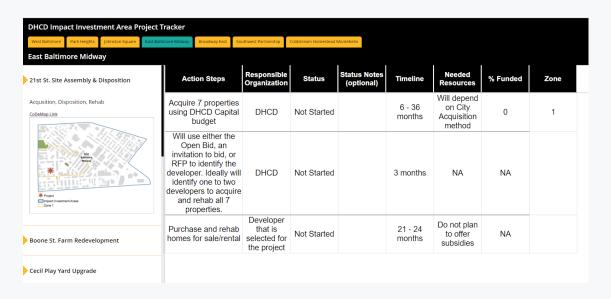
#### **About**

- Updated annually in the Fall
- •Allows agency to ensure that spending is distributed equitably throughout the City.
- •Robust filter options.

#### **Uses**

- Annual Capital Budget
  Planning (Fall-Early Winter)
- •Reference point to respond to spending inquiries from Elected Officials, Community Leaders, for Bill Reports, etc.

### **DHCD PROJECT TRACKER**



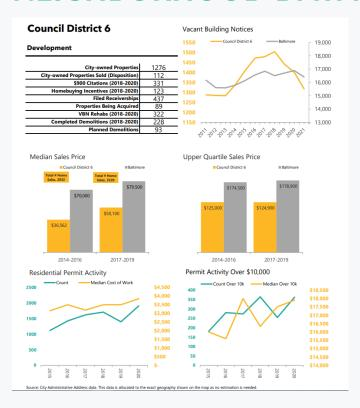
#### **About**

- •Implementation tool for IIA strategy documents
- •Contains detailed tracking information for all DHCD supported development projects in an IIA
- Updated by NDOs pre and post work group meetings

#### Uses

•Serves as both data-driven action plan and performance management tool for DHCD development projects in Impact Investment Areas.

### **NEIGHBORHOOD DATA PROFILES**



#### **About**

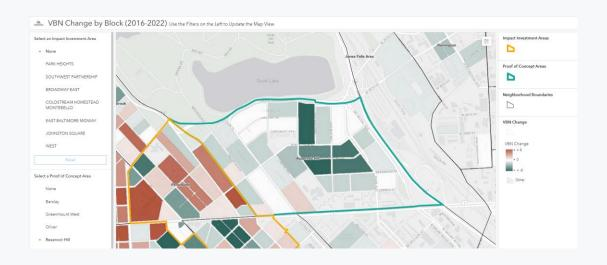
- Updated Annually
- Neighborhood specific demographic and DHCD activity profiles

#### Uses

- Used to inform DHCD interventions
- Community Education Tool
- Track neighborhood outcomes over time

BALTIMORE CITY DHCD 10 (S)

### **VBN CHANGE DASHBOARD**



#### **About**

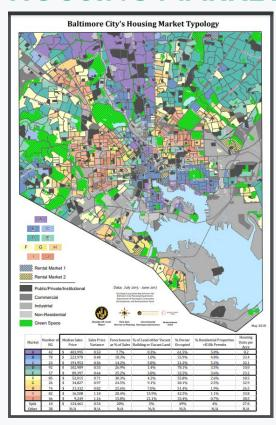
- Newest DHCD data tool
- Origins partnership with State HCD

#### Uses

- Visual tool to track vacancy trends over time in a neighborhood
- Track progress on DHCD development outcomes

BALTIMORE CITY DHCD 11 ( )

### **HOUSING MARKET TYPOLOGY**



#### **About**

- Housing market classification scheme based on quantitative data and statistical process known as "cluster analysis"
- Eight variables inform the typology
- Currently automating so DHCD will have an upgraded version of this tool

#### Uses

Strategically match agency resources based on neighborhood market conditions

# **AGENDA**

- CoDeMap Overview
- DHCD Data Tools
- Data Driven Decision Making



## **DECISION MAKING**

Users	Uses
DHCD Senior Team	1.Block Level Planning for Impact Investment Areas (NSCs, quarterly meetings)  2.Block Level planning for other key asset building areas in partnership with State HCD (iterative process)
DHCD Permits & Litigation Division	1.Strategic Demolition Planning (bi-weekly planning meeting)  2.Targeted Receivership Planning (biannual planning)
DHCD Development Division	1.Neighborhood Development Officers assist individuals interested in purchasing city-owned property (daily)  2.IIA Working groups (depends on meeting schedule of IIA working group)  3.Tax Sale Foreclosure of vacant property planning (annual caseload planning)
DHCD Staff	1.Property Information and History Search (daily)
City Agencies	1.Property Information and History Search (daily)  2.DHCD hosts program specific layers like Greenway Trails Network, Neighborhood Boundaries,  Elected Official Boundaries (depends on meeting schedule)  3.CPTED Planning in partnership with MONSE & BPD
General Public	1.Property History Search (daily)  2.Access to property & neighborhood information as well as <u>Key DHCD Tools</u>
Mayor's Office	1.Neighborhood Safety Walks (per Mayor's schedule)  2.CleanStat (biweekly)

BALTIMORE CITY DHCD 14 (())

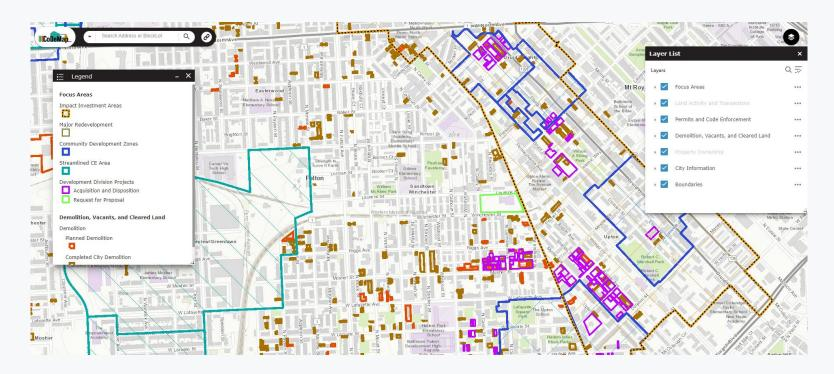
### **DECISION MAKING - BLOCK LEVEL PLANNING**





BALTIMORE CITY DHCD 15 (C

### **DECISION MAKING - DEMOLITION PLANNING**



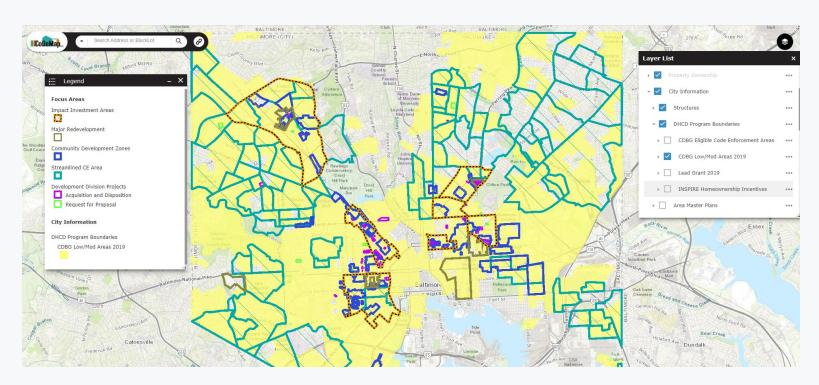
BALTIMORE CITY DHCD 16 (S)

### **DECISION MAKING - PROPERTY RESEARCH**



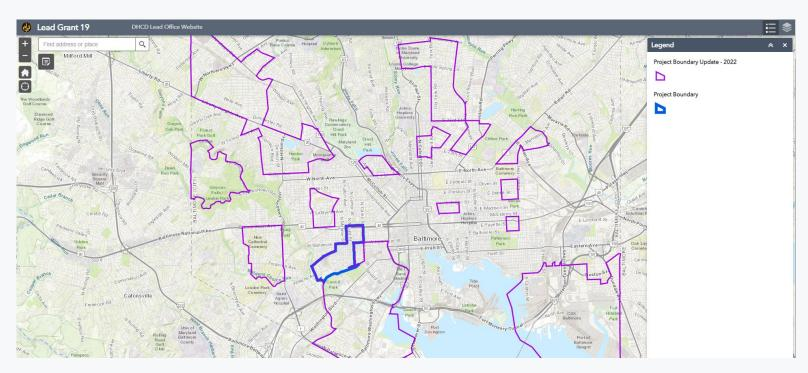
BALTIMORE CITY DHCD 17 🚫 🕃

### **DECISION MAKING - CDBG INVESTMENTS**



BALTIMORE CITY DHCD 18 ()(

### **DECISION MAKING - LEAD GRANT**



BALTIMORE CITY DHCD

# QUESTIONS

