For Internal Use Only



BALTIMORE CITY COUNCIL WAYS AND MEANS COMMITTEE

Mission Statement

The Committee on Ways and Means (WM) is responsible for ensuring taxpayer dollars are expended prudently and equitably. WM will exercise regular oversight of the City's budget, expenditures, loans, and other financial matters. The committee's areas of jurisdiction include: budget & appropriations, taxation, financial services, consumer protection, audits, and the Comptroller's Office.

The Honorable Eric T. Costello Chairman

PUBLIC HEARING

TUESDAY, DECEMBER 6, 2022 10:00 AM

COUNCIL CHAMBERS

Council Bill #22-0302

Sale of Property – 2801 Harford Road; A Portion of Block 4199, Revised Lot 9

CITY COUNCIL COMMITTEES

ECONOMIC AND COMMUNITY DEVELOPMENT

(ECD) Sharon Green Middleton, Chair John Bullock – Vice Chair Mark Conway Ryan Dorsey Antonio Glover Odette Ramos Robert Stokes Stafif: Jennifier Coates (410-396-1260)

WAYS AND MEANS (W&M)

Eric Costello, Chair Kristerfer Burnett Ryan Dorsey Danielle McCray Sharon Green Middleton Isaac "Yitzy" Schleifer Robert Stokes Staff: Marguerite Currin (443-984-3485)

PUBLIC SAFETY AND GOVERNMENT

OPERATIONS (SGO) Mark Conway – Chair Kristerfer Burnett Zeke Cohen Eric Costello Antonio Glover Phylicia Porter Odette Ramos Staff: Matthew Peters (410-396-1268)

EDUCATION, WORKFORCE, AND YOUTH(EWY)

Robert Stokes - Chair John Bullock Zeke Cohen Antonio Glover Sharon Green Middleton Phylicia Porter James Torrence Staff: Marguerite Currin (443-984-3485)

HEALTH, ENVIRONMENT, AND TECHNOLOGY

(HET) Danielle McCray – Chair John Bullock Mark Conway Ryan Dorsey Phylicia Porter James Torrence Isaac "Yitzy" Schleifer Staff: Matthew Peters (410-396-1268)

RULES AND LEGISLATIVE OVERSIGHT

(OVERSIGHT) Isaac "Yitzy" Schleifer, Chair Kristerfer Burnett Mark Conway Eric Costello Sharon Green Middleton Odette Ramos James Torrence Staff: Richard Krummerich (410-396-1266)

CITY OF BALTIMORE

BRANDON M. SCOTT, Mayor



OFFICE OF COUNCIL SERVICES

LARRY F. GREENE, Director 415 City Hall, 100 N. Holliday Street Baltimore, Maryland 21202 410-396-7215 / Fax: 410-545-7596 email: farry.greene@baltimorecity.gov

BILL SYNOPSIS

Committee: Ways and Means

Bill: 22-0302

Sale of Property – 2801 Harford Road; A Portion of Block 4199, Revised Lot 9

Sponsor: President Mosby at the request of the Comptroller's Office/Department of Real Estate[•] *Introduced:* December 5, 2022

Purpose:

For the purpose of authorizing the Mayor and City Council of Baltimore to sell, at either private sale, all its interest in certain property that is located at 2801 Harford Road, and consisting of a portion of Block 4199, Revised Lot 9, and is no longer needed for public use; and providing for a special effective date.

Effective: On the date it is enacted.

Agency Reports

Law Department	None as of this writing	
Department of Planning	None as of this writing	
Department of Housing and Community Development	None as of this writing	
Department of Real Estate	None as of this writing	
Department of Finance	None as of this writing	
Board of Estimates	Must be approved by BOE	

Analysis

Current Law

Article V – Comptroller; Section 5(b); Baltimore City Charter; outlines the rules, laws, regulations, and mandates <u>for the disposition of city property</u>.

Background

If enacted, Bill 22-0302 would authorize the sale of the property located at 2801 Harford Road; A portion of (Block 4199; Revised Lot 9) near and/or is in Clifton Park; in <u>Council District #14</u>.

<u>Clifton Park is located at 2801 Harford Road</u> and is a public urban park and national historic district located between the Coldstream-Homestead-Montebello and Waverly neighborhoods to the west and the Belair-Edison, Lauraville, Hamilton communities to the north in the northeast section of Baltimore, Maryland, United States.¹ *See attached pictures of the 2800 block of Harford Road*.

Also, see attached plat.

Upon approval by the Mayor and City Council, <u>the Board of Estimates</u> would have to approve the deal to finalize the disposition.

Additional Information

Fiscal Note: None

Information Source(s): City Charter, Wikipedia, and Introductory Bill 22-0302.

margueite millurien

Analysis by:Marguerite M. CurrinAnalysis Date:December 5, 2022

Direct Inquiries to: (443) 984-3485

¹ Wikipedia

Google Maps

2799 Harford Rd

This is the 2800 Block of Harford Road - house on the even side and Clifton Park on the other side




Image capture: Aug 2022 © 2022 Google



Cliftc

00.

Google Maps 2806 Harford Rd



Image capture: Sep 2022 © 2022 Google





Google Maps 2801 MD-147



Image capture: Aug 2022 © 2022 Google





WBCM CONTROL POINTS

PT	NORTH	EAST	DESCRIPTION
900	7771.0856	10578.9851	WBCM RCS
901	7644.5941	10226.1095	WBCM RCS
902	8011.2292	9696.9666	WBCM RCS
903	8155.2774	10042.4942	WBCM RCS
903	8155.2774	10042.4942	WBCM RCS

BALTIMORE CITY CONTROL POINTS

24016 34654	NORTH 6694.6500 7114.9310 7695.1320 7666.9190 10736.4500	EAST 9970.6280 10351.1000 8075.9030 6369.0030 8856.0400	DESCRIPTION STANDARD M T.S.B.C. MARI GALV. PLUG PLUG PLUG	ARKER
	8526.9112	11608.4788 11608.452	PLUG	CHECK COORDINATE PUBLISHED COORDINATE

PARCEL 'A' - LOT 1/2

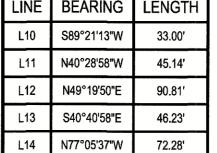
(THIS SHEET)

PT	NORTH	EAST	DESCRIPTION
332	7594.4518	9425.3650	PARCEL A LOT 1/2
333	8324,2314	10119.6957	PARCEL A LOT 1/2
334	8388.3615	10638.7592	PARCEL A LOT 1/2
335	7955.4728	11091.9814	PARCEL A LOT 1/2
336	8501.5473	11583.8548	PARCEL A LOT 1/2
337	9149.6294	10901.7386	PARCEL A LOT 1/2
338	9367.1739	11109.2168	PARCEL A LOT 1/2
339	10116.4221	10210.3374	PARCEL A LOT 1/2
340	11040.7695	9074.7119	PARCEL A LOT 1/2
341	10120.1197	10161.0728	R=1424.00'
342	10873.6259	8952.7664	PARCEL A LOT 1/2
343	10030.3494	8426.8928	PARCEL A LOT 1/2
344	9541.3273	8102.8317	PARCEL A LOT 1/2
345	10018.9664	7382.0578	R=864.67'
346	9329.4404	7903.7935	PARCEL A LOT 1/2
347	3608.1304	12233.2037	R=7174.76'
348	8854.8807	7339.4533	PARCEL A LOT 1/2
349	7986.6295	8149.2226	R=1187.26'
350	8723.9023	7218.6232	PARCEL A LOT 1/2
351	7665.1407	6379.8125	PARCEL A LOT 1/2
352	7458.5681	6211.2481	PARCEL A LOT 1/2
358	7021.1715	6564.2067	PARCEL A LOT 1/2
359	6802.5459	7285.0106	PARCEL A LOT 1/2
360	7323.0157	6656.6061	PARCEL A LOT 1/2
361	9134.2037	7657.1931	PARCEL A LOT 1/2
362	9099.8702	7686.4989	PARCEL A LOT 1/2
363	9040.6898	7617.6212	PARCEL A LOT 1/2
364	9075.7474	7587.4852	PARCEL A LOT 1/2

PARCEL LINE TABLE				
LINE	BEARING	LENGTH		
L10	S89°21'13"W	33.00'		
L11	N40°28'58"W	45.14'		
L12	N49°19'50"E	90.81'		
L13	S40°40'58"E	46.23'		
L14	N77°05'37"W	72.28'		

	PARCEL CURVE DATA						
NO.	RADIUS	LENGTH	CHORD BEARING	CHORD LENGTH	DELTA	TANGENT	
C1	1424.00'	207.08'	N36°06'50"E	206.90'	8°19'56"	103.72'	
C2	864.67'	292.10'	N43°12'33"E	290.71'	19°21'19"	147.45'	
C3	7174.76'	314.55'	N51°37'43"E	314.53'	2°30'43"	157.30'	
C4	7174.76'	332.15'	N48°19'12"E	332.12'	2°39'09"	166.10'	
C5	1187.26'	178.37'	N42°41'32"E	178.20'	8°36'28"	89.35'	

SINCLAIR LANE



346 9329.4404 347 3608.1304 348 8854.8807 349 7986.6295 350 8723.9023 351 7665.1407 352 7458.5681 358 7021.1715 359 6802.5459 360 7323.0157 361 9134.2037	7903.7935 12233.2037 7339.4533 8149.2226 7218.6232 6379.8125 6211.2481 6564.2067 7285.0106 6656.6061 7657.1931	PARCEL A LOT 1/2 R=7174.76' PARCEL A LOT 1/2 R=1187.26' PARCEL A LOT 1/2 PARCEL A LOT 1/2			LOT	1/2	344- 346- 346-	W333358
3629099.87023639040.68983649075.7474	7686.4989 7617.6212 7587.4852	PARCEL A LOT 1/2 PARCEL A LOT 1/2 PARCEL A LOT 1/2			$\left(\begin{array}{c} 8-1\\ 419\end{array}\right)$			
FOUND M	ONUME	NTATION				361 L11 L13 364 L13 362	≫ MAYOR ¢ CIT	ry cour
PT NORTH 602 7735.8780 603 7620.2834 604 7844.1919 605 7615.5661 606 8095.6390 607 8324.4955 608 10038.6474	EAST 10583.5751 10207.2036 9662.9622 9901.0644 10359.3323 10120.0858 10080.6043	DESCRIPTION 1" IPF 1" IPF CONC MON W/PUNCH HOLE IN D CONC MON W/PUNCH HOLE IN D CONC MON W/PUNCH HOLE IN D 12" CONC CASSON W/REBAR 1" IPF	ISC "S. J. MARTINET" ISC "S. J. MARTINET"	N 38°23'18" E 65.10'	5 38°23'18 134.83'	363 J L12	B. P. \$ S. PLA	EL 'F'
			مد	HORD ROAD	S #9°28'08" F #13.0		ENT FOR PUBLIC USE	
			N N N N N N N N N N N N N N N N N N N	🔬 🖊 LOT 8 RI	EMAINDER USE PARCEL 255 LAT No. 9-D-9 R 0.1462 AC. +/- 35,048 S.F. 0.8046 AC 28,680 S.F. 0.6584 AC 6,368 S.F. 0.1462 AC	RES +/-	S 38°56'17" W 157.61' 407.0 468.22, WIDE 308	3097 3097
	LOT	352 - 2 2			CHORD	ON= N6° 28' 04"W LENGTH= 162.11' LENGTH= 180.33' RADIUS= 114.00'	44 × 65.	2,56
	(<u>8-</u> 419		TY 360	EASEMENT F	FOR PUBLIC USE	655 ⁵⁵ 51.10000		1,9
			358	N 73°07'37" W 753.23'	(358-359) L14 			
Reve DEPARTMENT OF	GENERAL SEF	T <u>a 9/20/</u> B2L NICES DATE		MAYOR P	LOT 1/2 ¢ CITY COUNCIL PARCEL 'B' . PLAT No. 9-D-5		X RAILROAD DN MAP V33284	
	. 1							

8/26/2022

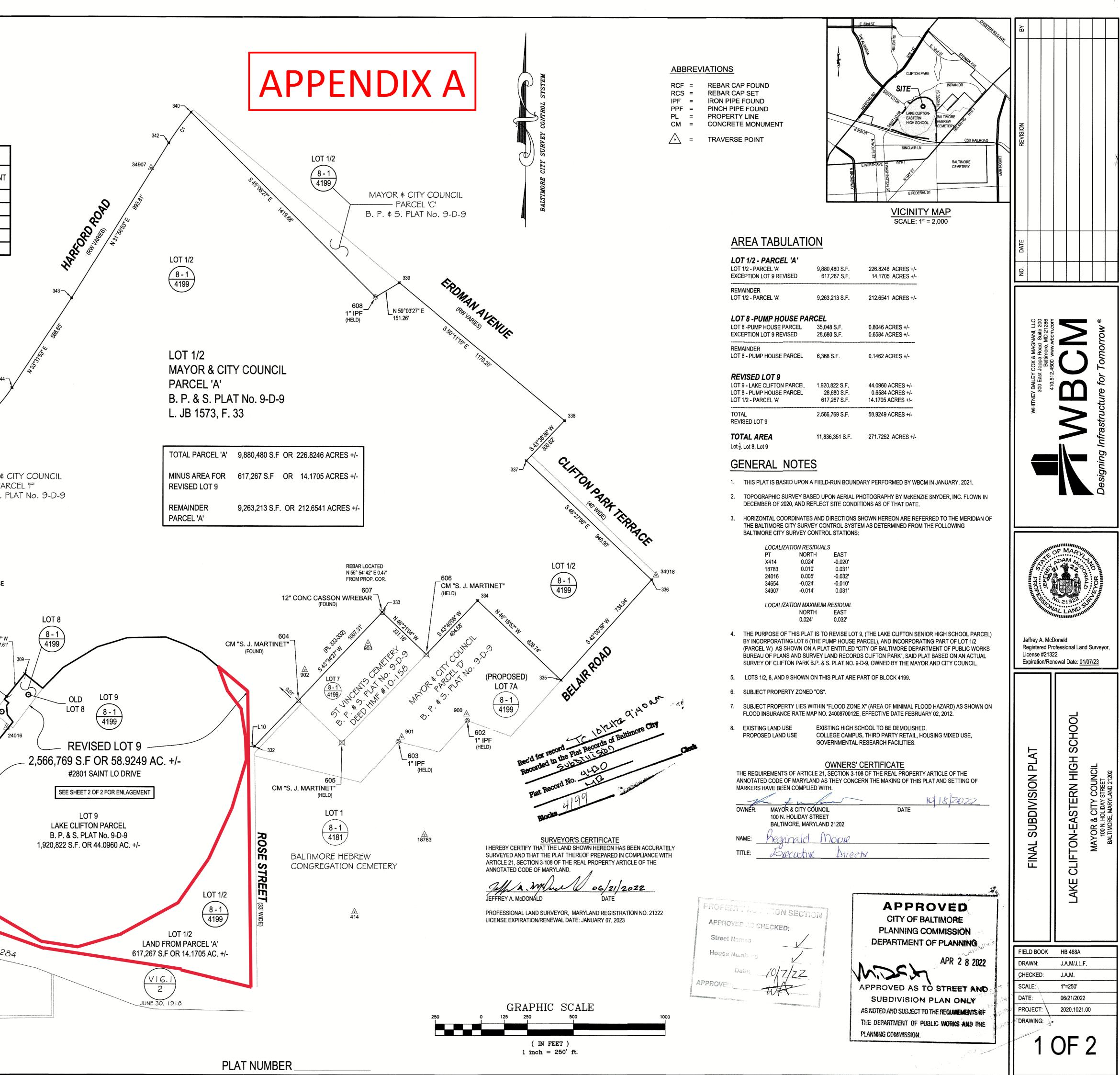
DATE

BALTIMORE CITY RECREATION AND PARKS DATE

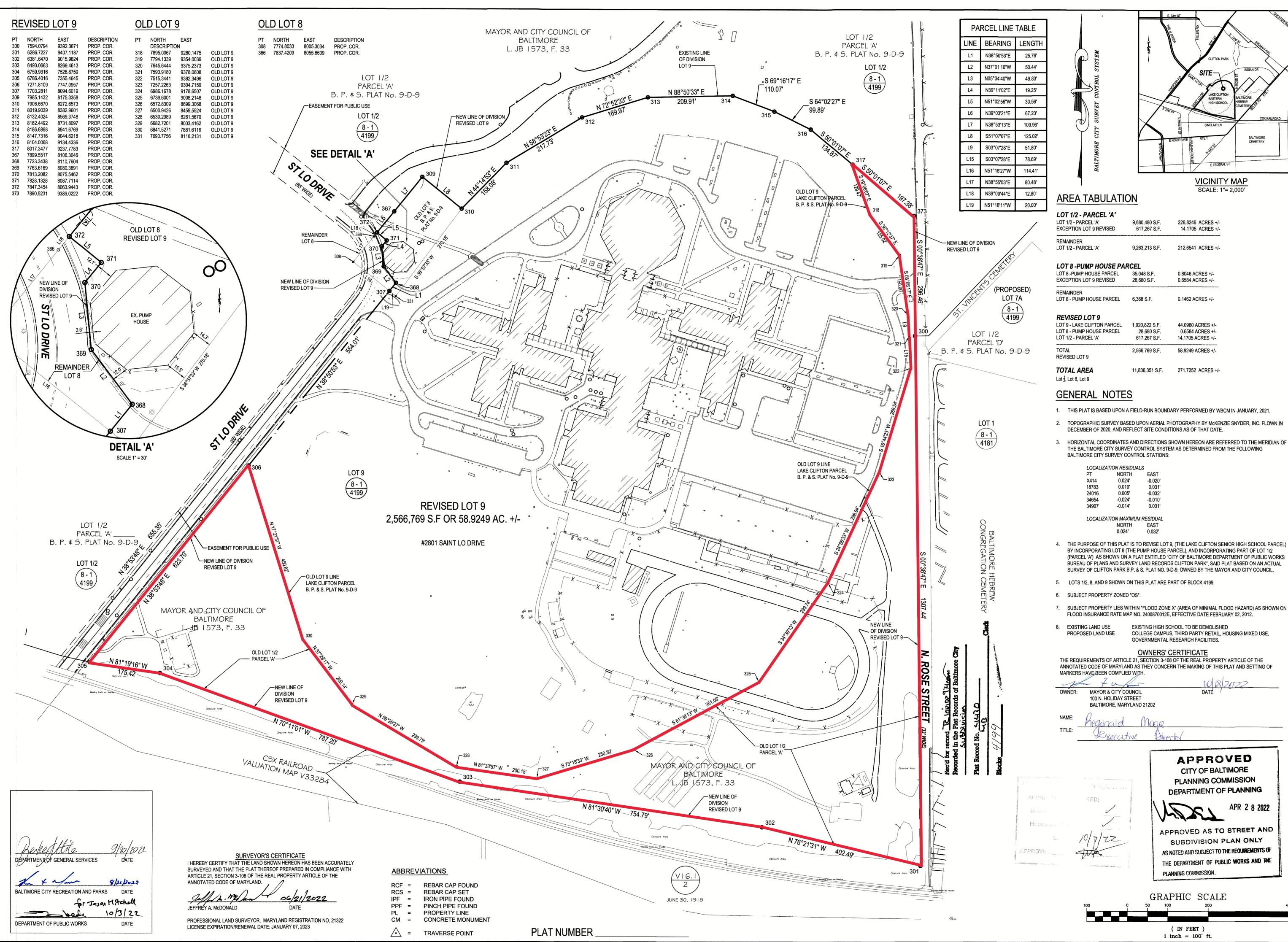
P:\surveys\JOBS_2020\20102100 - LAKE CLIFTON HS\DWG\20102100-Subdivision Plat.dwg

DEPARTMENT OF PUBLIC WORKS

for Jason Mitchell



© WBCM 2022

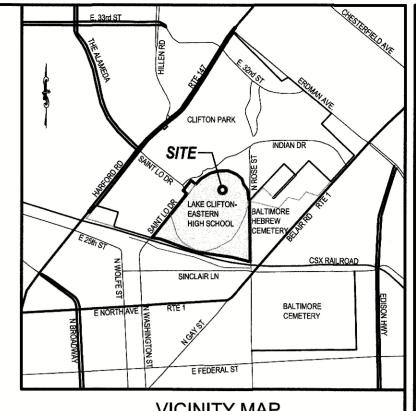


P:\surveys\JOBS_2020\20102100 - LAKE CLIFTON HS\DWG\20102100-Subdivision Plat.dwg

PARCEL LINE TABLE LINE BEARING LENGTI L1 N38°50'53"E 25.76' L2 N37°01'16''W 50.44' L3 N05°34'40"W 49.83' L4 N39°11'02"E 19.25' L5 N51°02'56"W 30.56' L6 N39°03'21"E 67.23'				
L1 N38°50'53"E 25.76' L2 N37°01'16"W 50.44' L3 N05°34'40"W 49.83' L4 N39°11'02"E 19.25' L5 N51°02'56"W 30.56'	PARCEL LINE TABLE			
L2 N37°01'16"W 50.44' L3 N05°34'40"W 49.83' L4 N39°11'02"E 19.25' L5 N51°02'56"W 30.56'	Н			
L3 N05°34'40"W 49.83' L4 N39°11'02"E 19.25' L5 N51°02'56"W 30.56'				
L4 N39°11'02"E 19.25' L5 N51°02'56"W 30.56'				
L5 N51°02'56"W 30.56'				
L6 N39°03'21"E 67.23'				
L7 N38°53'13"E 109.96'				
L8 S51°07'07"E 125.02'				
L9 S03°07'28"E 51.80'				
L15 S03°07'28"E 78.69'				
L16 N51°18'27"W 114.41'				
L17 N38°55'03"E 80.48'				
L18 N39°09'44"E 12.80'				
L19 N51°18'11"W 20.00'				

Clerk	
OU	1
Record No. <u>41470</u>	661;
ord N	47,
B.	8





DT 1/2 - PARCEL 'A'		
T 1/2 - PARCEL 'A'	9,880,480 S.F.	226.8246 ACRES +/-
CEPTION LOT 9 REVISED	617,267 S.F.	14.1705 ACRES +/-
MAINDER	ی بروی همی بیم در می می می می می این این این این این این این این این ای	وی و مورد و و و په در و و معروف و مورد و مورد و مورد و و
T 1/2 - PARCEL 'A'	9,263,213 S.F.	212.6541 ACRES +/-
DT 8 -PUMP HOUSE PA	RCEL	
T 8 -PUMP HOUSE PARCEL	35,048 S.F.	0.8046 ACRES +/-
CEPTION LOT 9 REVISED	28,680 S.F.	0.6584 ACRES +/-
		0.000+7.01(20 -7-
MAINDER		
T 8 - PUMP HOUSE PARCEL	6,368 S.F.	0.1462 ACRES +/-
EVISED LOT 9		
T 9 - LAKE CLIFTON PARCEL	1,920,822 S.F.	44.0960 ACRES +/-
T 8 - PUMP HOUSE PARCEL	28,680 S.F.	0.6584 ACRES +/-
T 1/2 - PARCEL 'A'	617,267 S.F.	14.1705 ACRES +/-
		an anna a' ann an
TAL	2,566,769 S.F.	58.9249 ACRES +/-
VISED LOT 9		
DTAL AREA	11,836,351 S.F.	271.7252 ACRES +/-
	1,000,001 0.1 .	ZTITZOZ AUNEO "
1 Lot 8 Lot 9		

- 3. HORIZONTAL COORDINATES AND DIRECTIONS SHOWN HEREON ARE REFERRED TO THE MERIDIAN OF

OCALIZA	TION RESIDUAL	S
т	NORTH	EAST
X4 14	0.024'	-0.020'
8783	0.010'	0.031'
24016	0.005'	-0.032'
34654	-0.024'	-0.010'
34907	-0.014'	0.031'

- 4. THE PURPOSE OF THIS PLAT IS TO REVISE LOT 9, (THE LAKE CLIFTON SENIOR HIGH SCHOOL PARCEL) (PARCEL 'A') AS SHOWN ON A PLAT ENTITLED "CITY OF BALTIMORE DEPARTMENT OF PUBLIC WORKS



FINAL SUBDIVISION PLAT	LAKE CLIFTON-EASTERN HIGH SCHOO	MAYOR & CITY COUNCIL 100 N. HOLIDAY STREET BALTIMORE, MARYLAND 21202	
FIELD BOOK	HB 468A		
DRAWN:	J.A.M/J.L.F		
CHECKED:	J.A.M.		
SCALE:	1"=100'		
DATE:	DATE: 06/21/2022		
PROJECT:	2020.1021.	00	
DRAWING:	OF	2	

© WBCM 2022